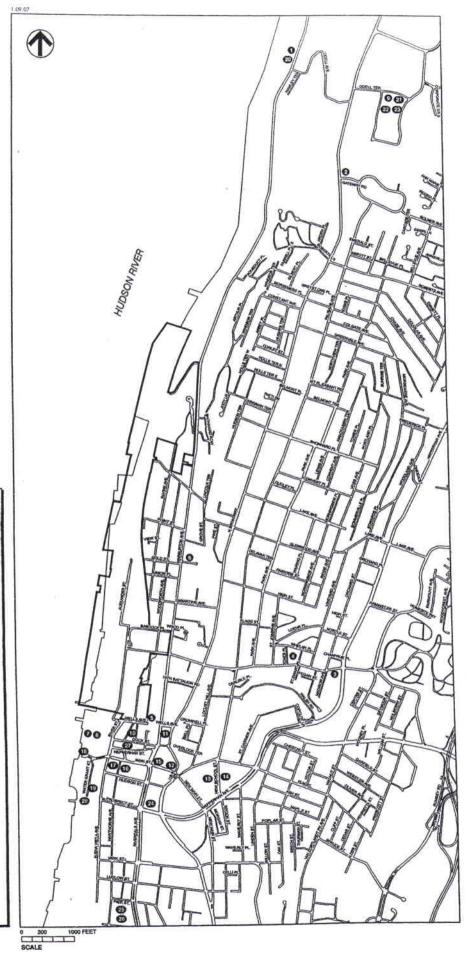
APPENDIX "C" OTHER PLANNED DEVELOPMENTS

OTHER PLANNED DEVELOPMENTS

The City of Yonkers provided a list of planned developments for the area and is included in this Appendix. Based on a review of this list and discussions with the City, certain developments were included as part of the total background growth factor of 6% due to the size and/or distance from the study area.

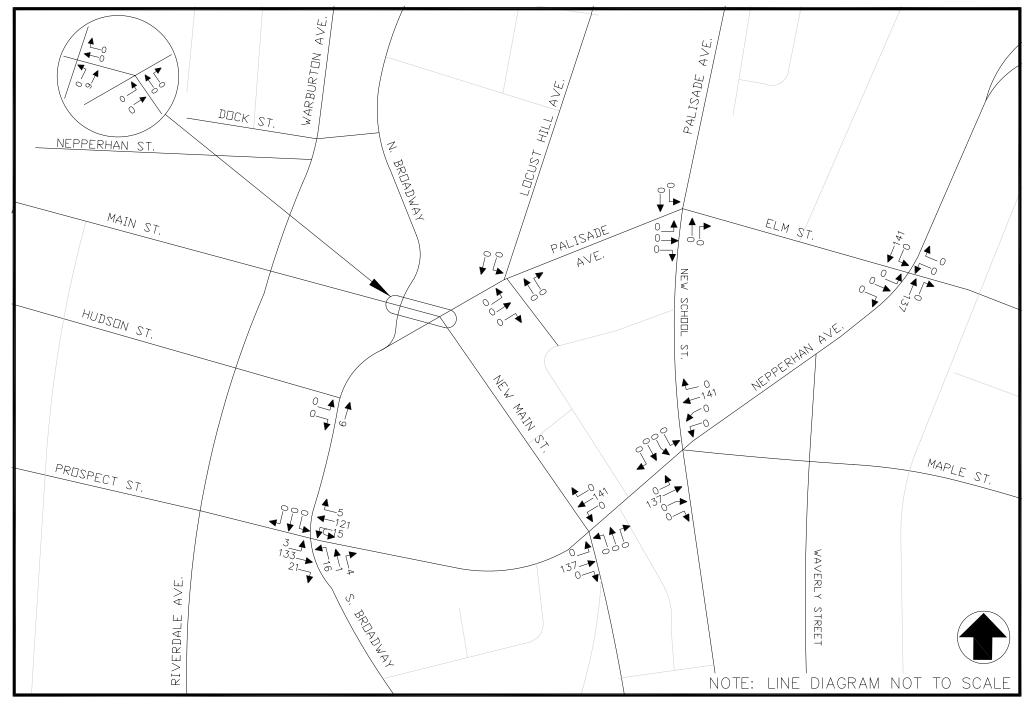
For other projects in the area which would have a greater impact within the study area, traffic was added to the roadway network. These developments include Yonkers Green (#3), Ashburton Avenue, Redevelopment (#4), i_Park Phase 2 (#5), Collins Phase 2 (#8), Greystone (#11), Main Street Lofts (#16), Homes for America (#17) and Buena Vista Phase 1 & 2 (#19). The other development traffic volumes for these specific developments are show on Figures No. 8A through 8F for the Weekday Peak AM Highway Hour, Figures No. 9A through 9F for the Weekday Peak PM Highway Hour and on Figures No. 10A through 10F for the Saturday Peak Hour.





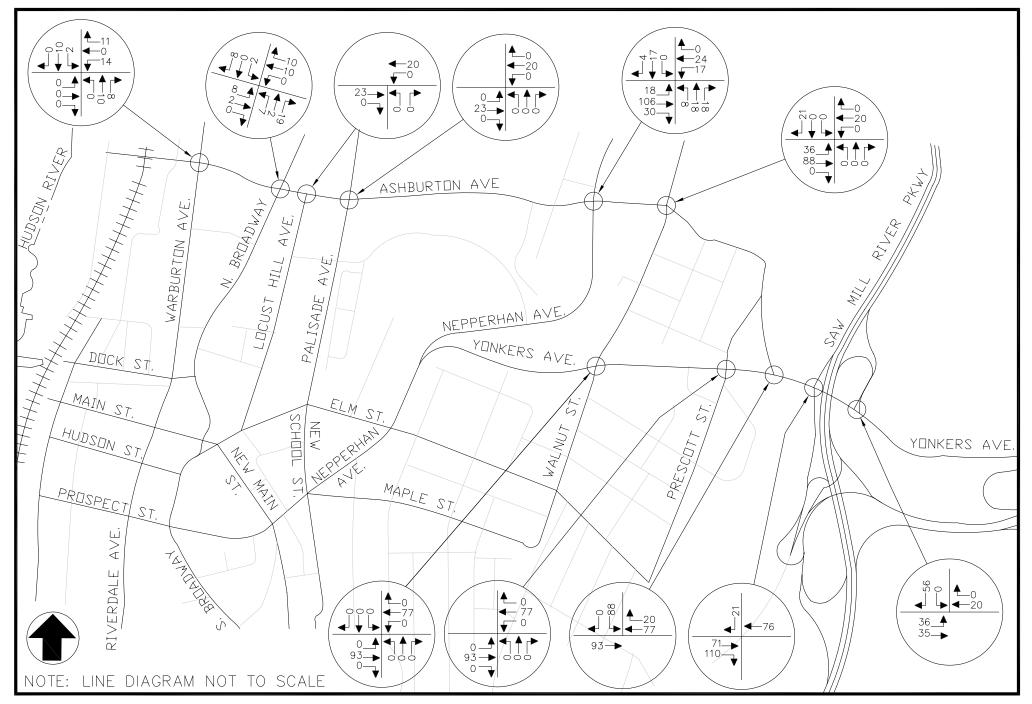
, 28

<u>I</u> D	Name	Address	Description
1	Ginsburgh Development	1105-1135 Warburton Avenue	353 residential units
2	900 N Broadway	900 N Broadway	25,000 sf medical office
3)	Yonkers Green	Ashburton & Nepperhan	124 (town homes/condos)
4)	Ashburton Avenue Redevelopment	Ashburton Avenue	Approximately 300 new residential units, replacement of existing residential units, retail and office space
5	I-Park Phase 2	Warburton Avenue	100,000 sf office space with 300 parking spaces (on 4 levels), 30,000 sf retail space
6	Charter School	Warburton Avenue @ Halcyon Place	Rehab of shopping defunct shopping center (150 to 200 Students)
7	Hudson Park Phase II	Dock Street	153-slip marina
8	Collins Phase 2	75 Dock Street	312 residential units
9	Verizon	Southern Westchester Executive Park	25,000 sf switching station for Mobil phones
10	Restaurant 2	31 Dock Street	2,100 sf restaurant
	GREYSTONE		
(11)	North Broadway Lofts	49 N Broadway	40 residential lofts
12	Stan-Lou Building	27 North Broadway	15 residential units
13_	Gateway Center	-parcels surrounding <u>proposed</u>	850 Residential units, 475,000 SF Office, 150 Room Hotel, 465,000 sf Retail, 15 screen Movie Theatre, 6,500 Seat ballpark
44	Ballpark Phase 1	Getty Square Parking Area	6,500-seat ballpark
15	Old Furniture Storage/Cooks	14 Warburton Ave	4,400 sf retail, 12 residential units
16	Main Charlet I . 6		
•	Main Street Lofts	68 Main Street	12,000 sf retail, 171 residential lofts
17	Homes for America	86 Main Street	12000 sf retail and 58,000 sf office (6 stories), 600-space parking garage
18	Xaviar's	Yonkers Pier, end of Main	6,000 sf restaurant (240 seats)
19	Buena Vista Phase	45 Buena Vista Avenue	conversion of period building into a restaurant. (iazz club 2,000 sf retail, and 40 live-work lofts with underground parking
20	Buena Vista Phase 2	61 Buena Vista	7,500 sf retail, 60 residential units
21	1077 Warburton Avenue		71 Residential Units
22	Animal Specialty Center	Southern Westchester Executive Park	25,000 sf
23	Mariott	Southern Westchester Executive Park	109 room hotel
24	Hampton Inn	Southern Westchester Executive Park	120 room hotel
25	Proctor Theatre	53 South Broadway	1,200 seat theatre
26	171 Riverdale Avenue	171 Riverdale Avenue	19 Apartments
27	179 Riverdale	179 Riverdale	83 Senior Apts
28	Larkin Square River Improvement	Saw Mill River beneath Larkin Square	This waterway/riverwelk will become integral part of public landscape
29	Yonkers Downtown Sites H & I	Watefront (Parcels H & I)	386 luxury residential condominiums in one 30- story tower and several low- to mid-rise buildings as well as 762 parking spaces; replacement of at grade parking let used by Serlinshaw-House residential with new parking garage

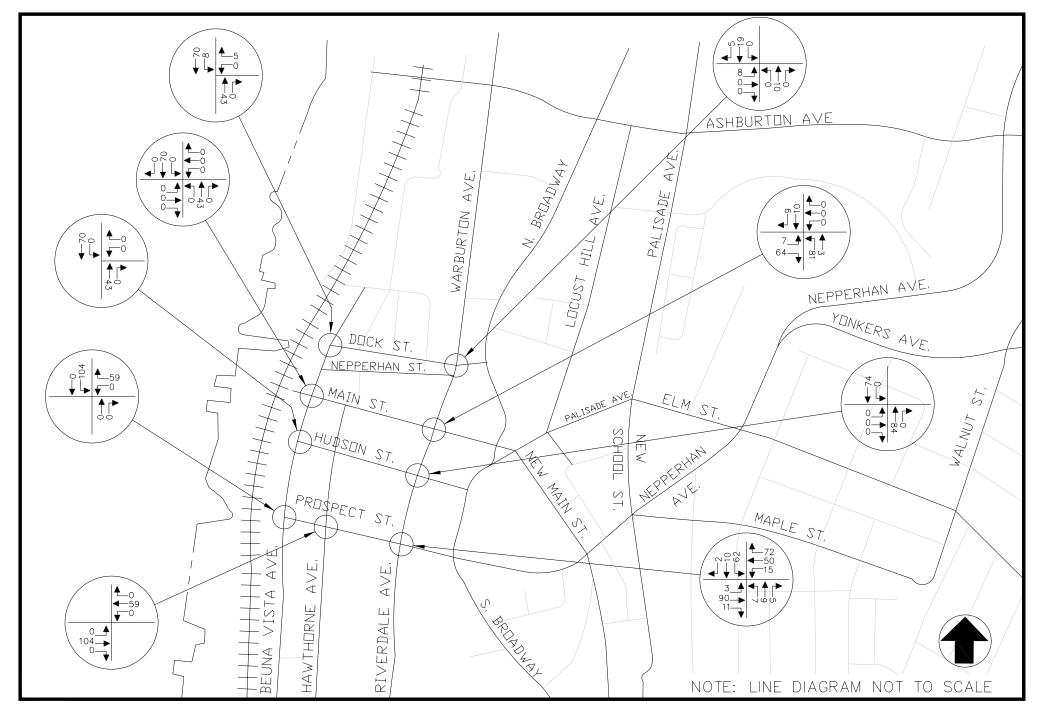


SFC YONKERS YONKERS, NEW YORK

OTHER DEVELOPMENT TRAFFIC VOLUMES
WEEKDAY PEAK AM HIGHWAY HOUR

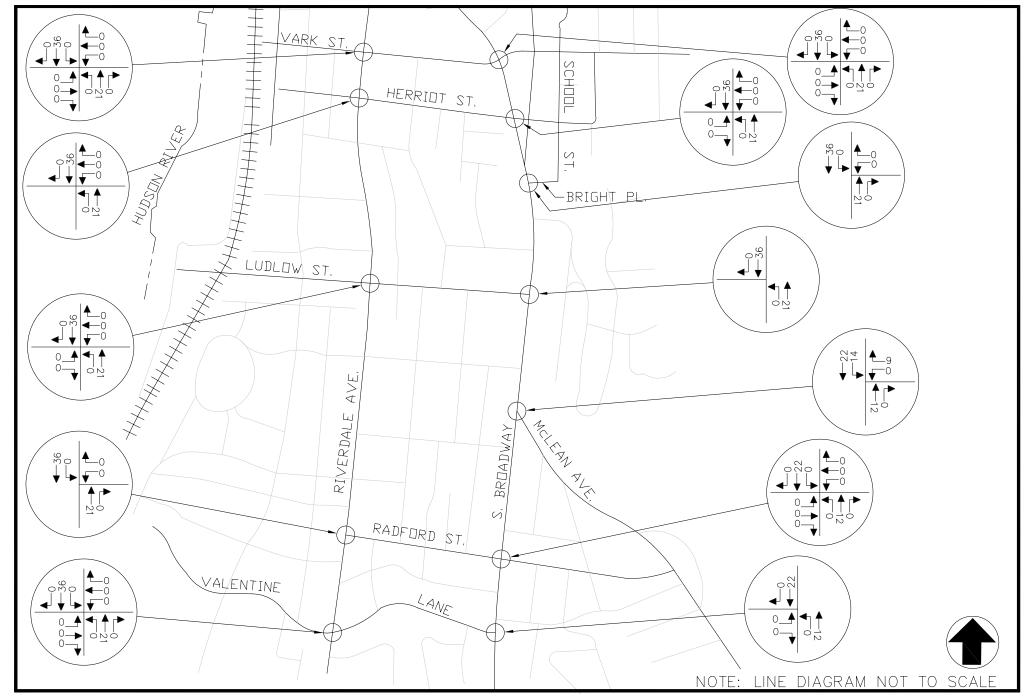


OTHER DEVELOPMENT TRAFFIC VOLUMES
WEEKDAY PEAK AM HIGHWAY HOUR



SFC YONKERS YONKERS, NEW YORK

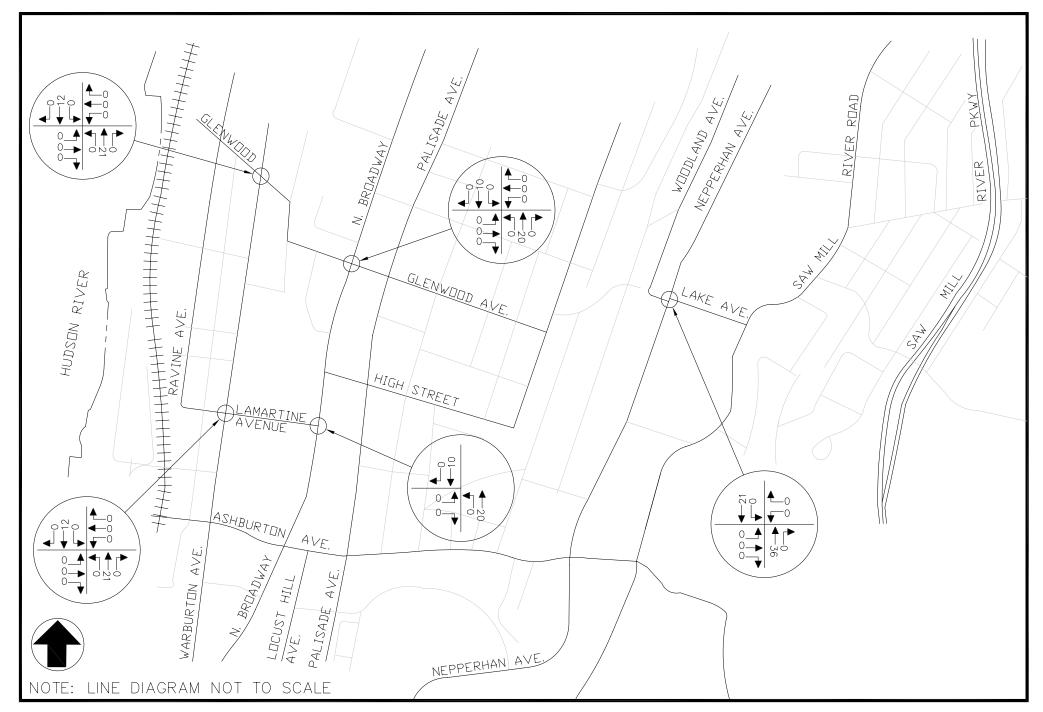
OTHER DEVELOPMENT TRAFFIC VOLUMES
WEEKDAY PEAK AM HIGHWAY HOUR



OTHER DEVELOPMENT TRAFFIC VOLUMES WEEKDAY PEAK AM HIGHWAY HOUR



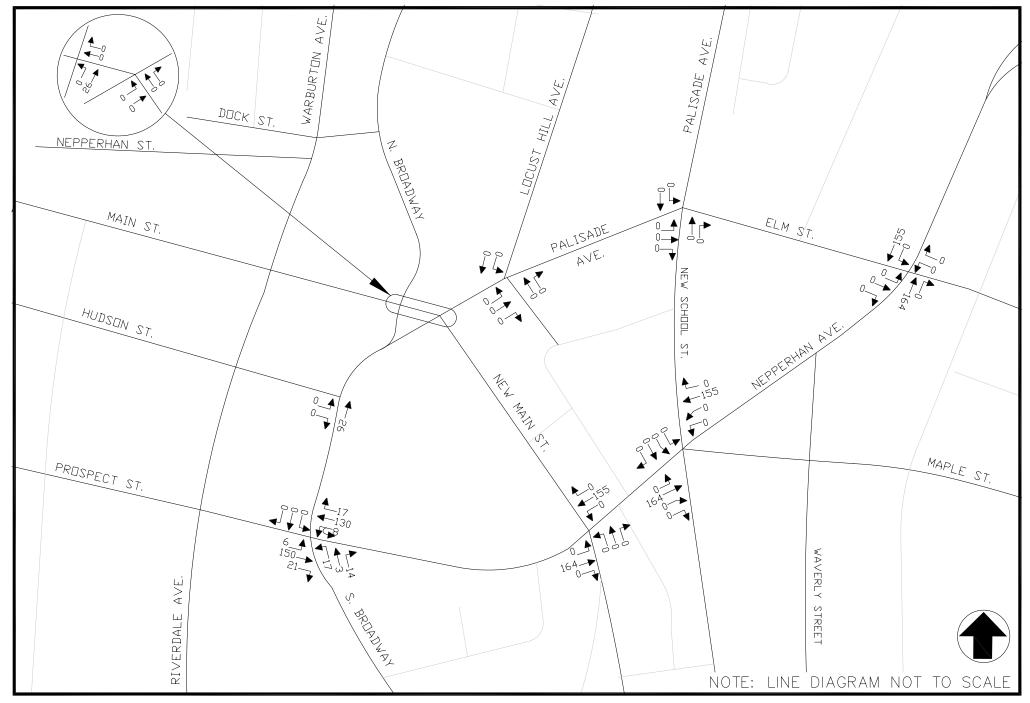
OTHER DEVELOPMENT TRAFFIC VOLUMES WEEKDAY PEAK AM HIGHWAY HOUR



OTHER DEVELOPMENT TRAFFIC VOLUMES
WEEKDAY PEAK AM HIGHWAY HOUR

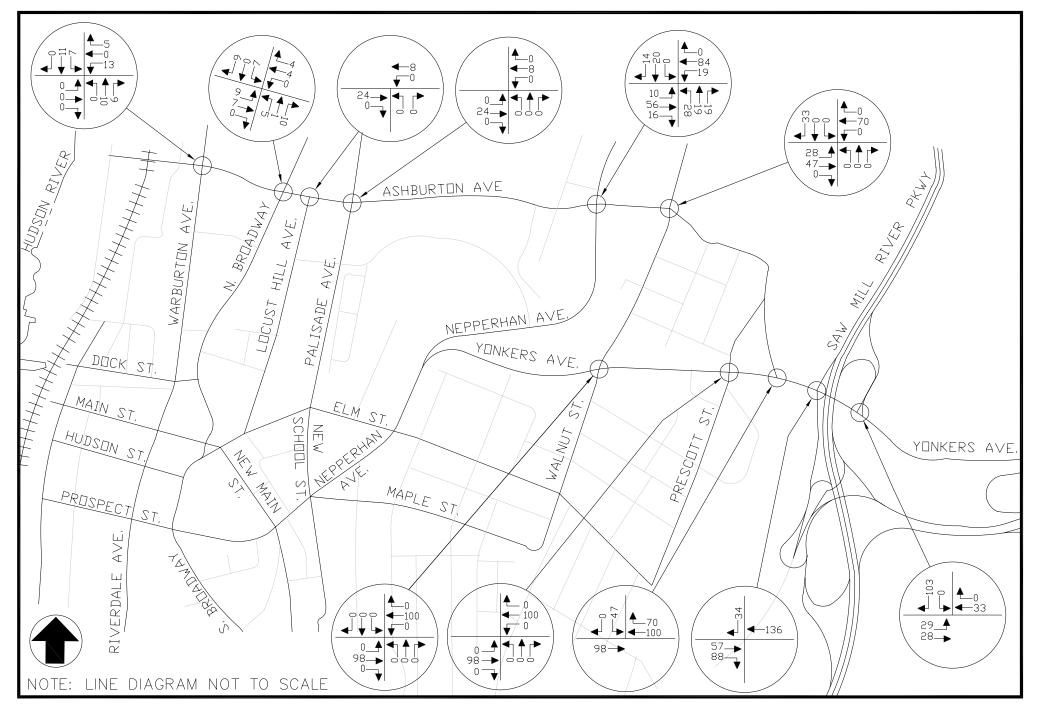
JOHN COLLINS ENGINEERS, P.C. HAWTHORNE, NEW YORK

PROJECT NO. 281 DATE: APRIL 2007

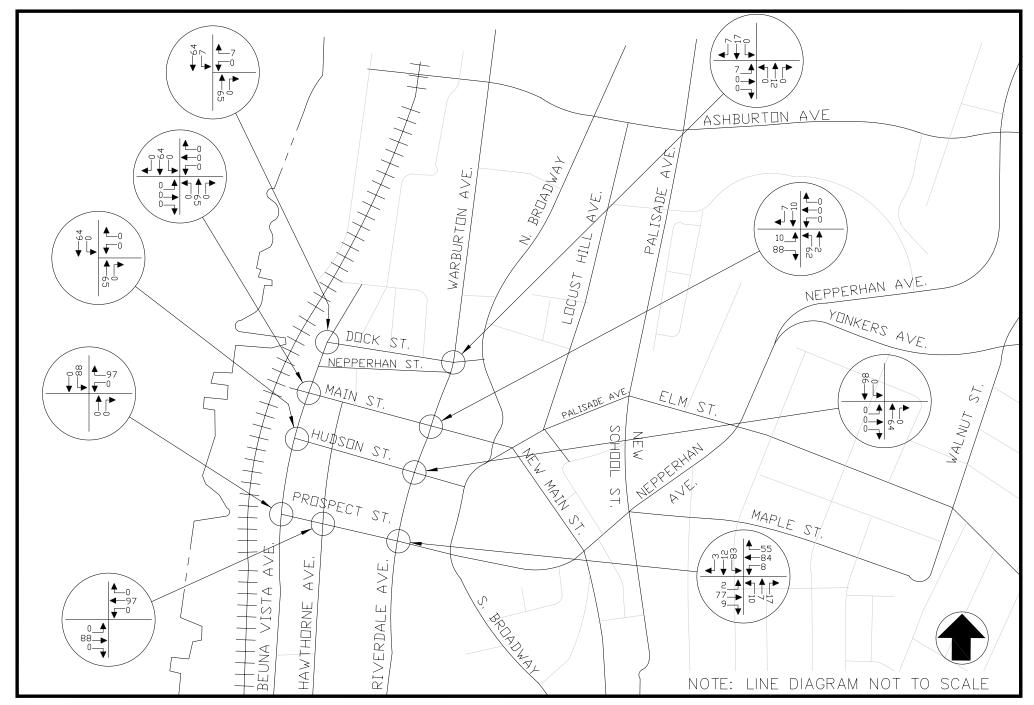


SFC YONKERS YONKERS, NEW YORK

OTHER DEVELOPMENT TRAFFIC VOLUMES
WEEKDAY PEAK PM HIGHWAY HOUR

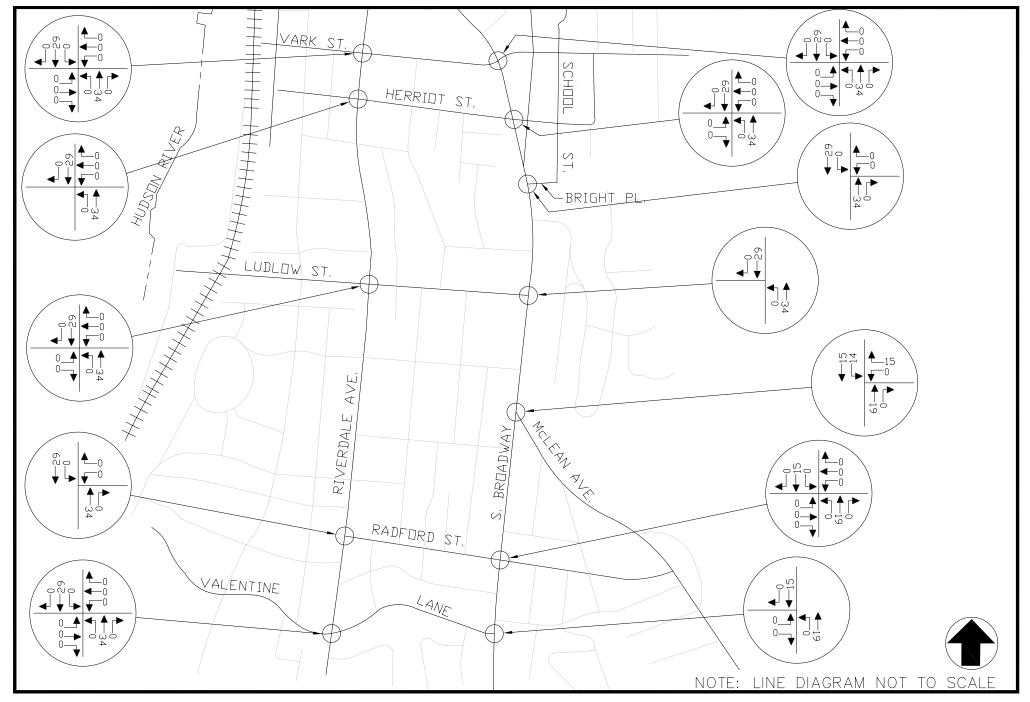


OTHER DEVELOPMENT TRAFFIC VOLUMES
WEEKDAY PEAK PM HIGHWAY HOUR



SFC YONKERS YONKERS, NEW YORK

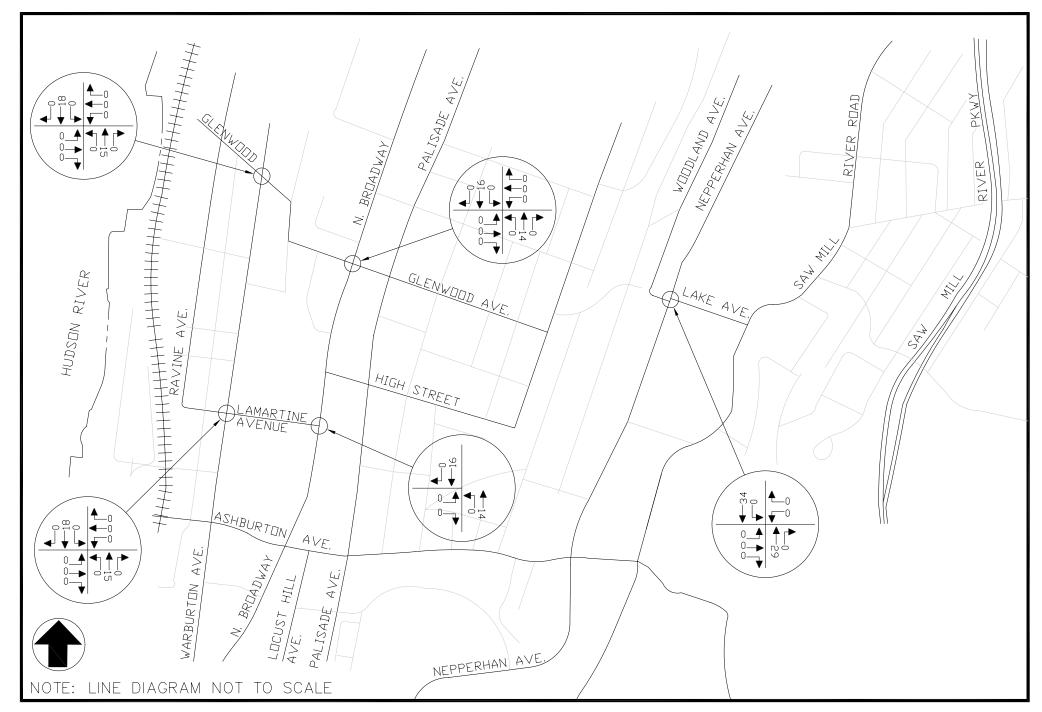
OTHER DEVELOPMENT TRAFFIC VOLUMES
WEEKDAY PEAK PM HIGHWAY HOUR



OTHER DEVELOPMENT TRAFFIC VOLUMES WEEKDAY PEAK PM HIGHWAY HOUR



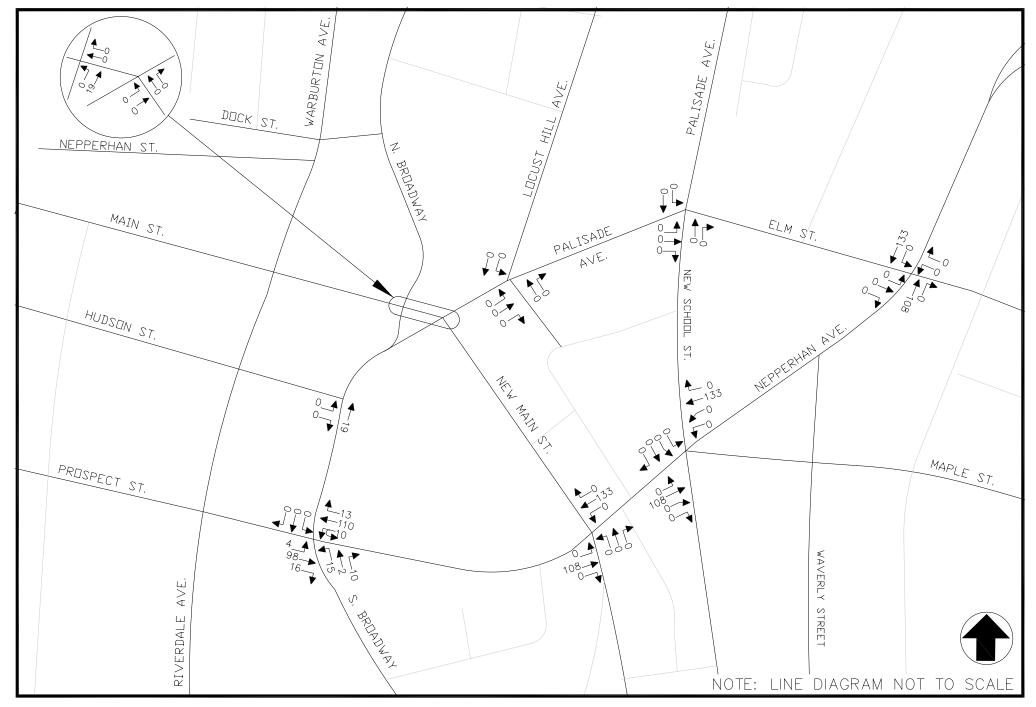
OTHER DEVELOPMENT TRAFFIC VOLUMES WEEKDAY PEAK PM HIGHWAY HOUR



OTHER DEVELOPMENT TRAFFIC VOLUMES
WEEKDAY PEAK PM HIGHWAY HOUR

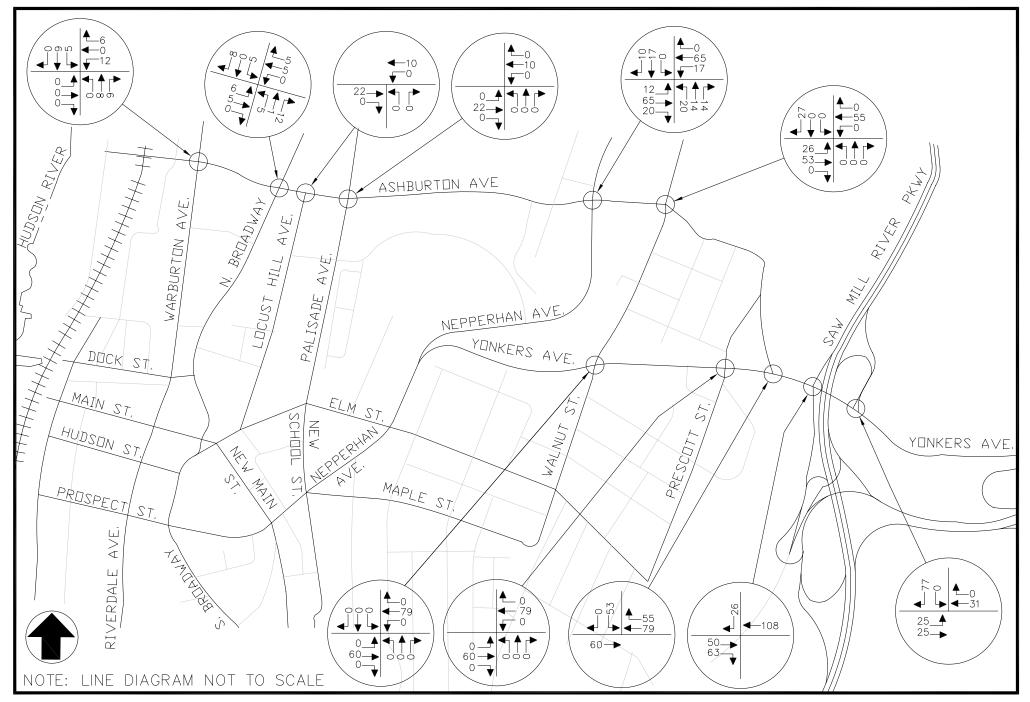
JOHN COLLINS ENGINEERS, P.C. HAWTHORNE, NEW YORK

PROJECT NO. 281 DATE: APRIL 2007

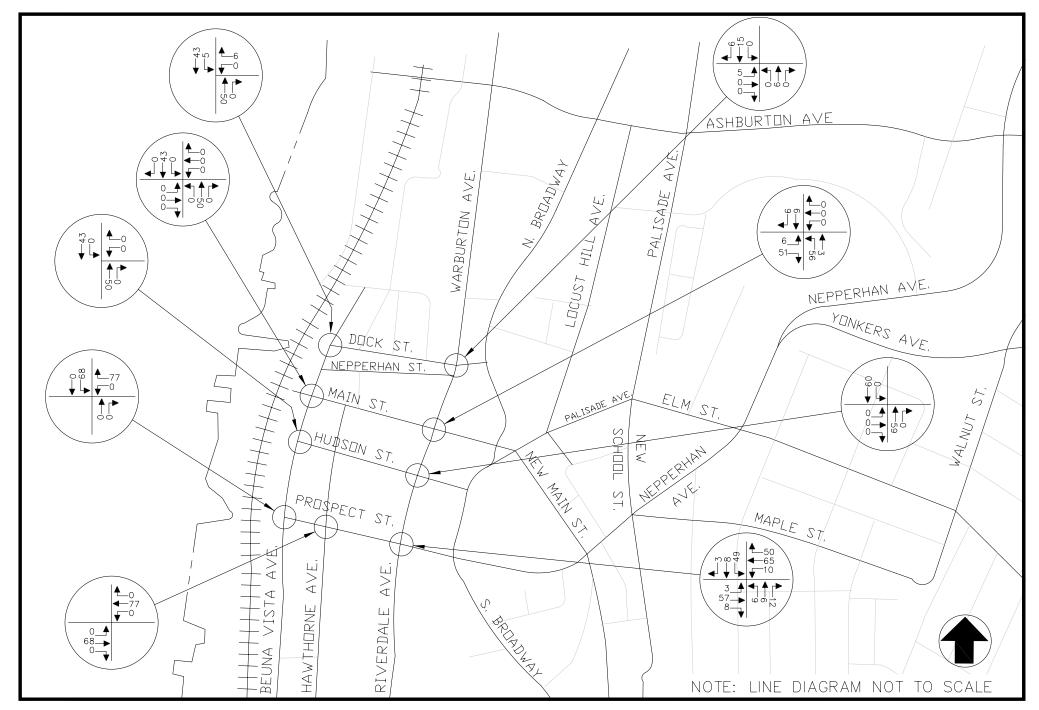


SFC YONKERS YONKERS, NEW YORK

OTHER DEVELOPMENT TRAFFIC VOLUMES
SATURDAY PEAK HOUR

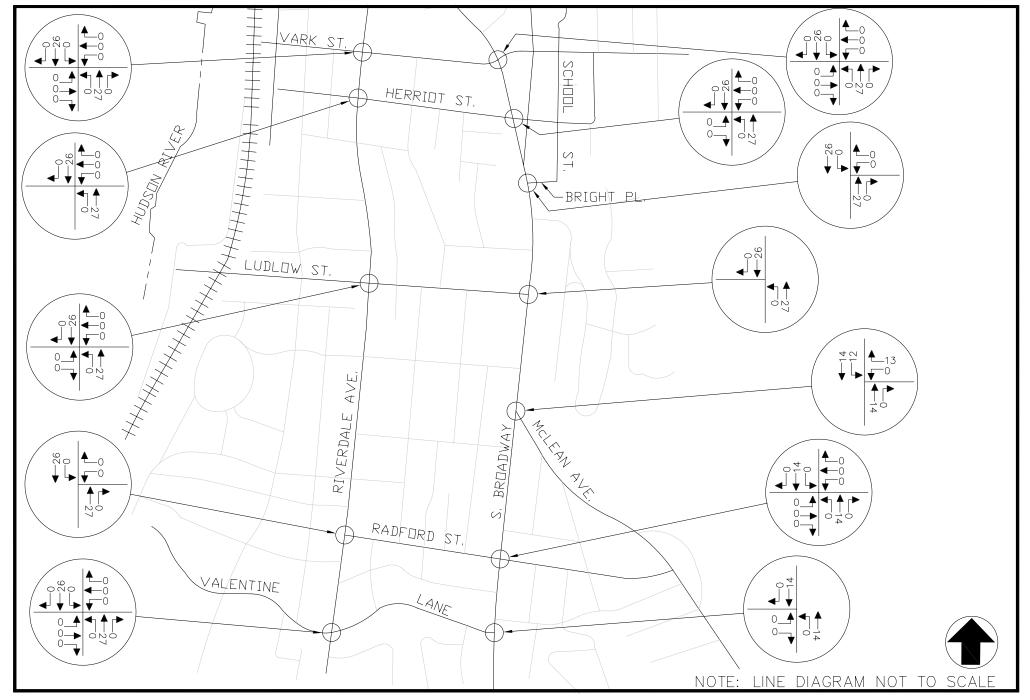


OTHER DEVELOPMENT TRAFFIC VOLUMES
SATURDAY PEAK HOUR



SFC YONKERS YONKERS, NEW YORK

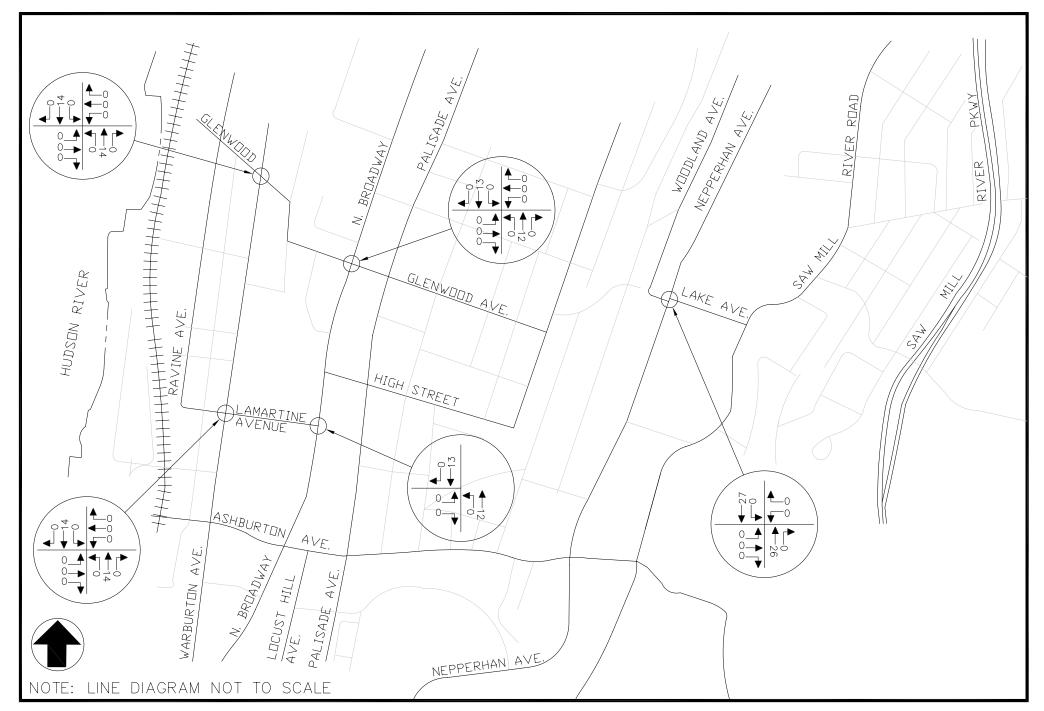
OTHER DEVELOPMENT TRAFFIC VOLUMES
SATURDAY PEAK HOUR



OTHER DEVELOPMENT TRAFFIC VOLUMES SATURDAY PEAK HOUR



OTHER DEVELOPMENT TRAFFIC VOLUMES SATURDAY PEAK HOUR



SFC YONKERS YONKERS, NEW YORK

OTHER DEVELOPMENT TRAFFIC VOLUMES
SATURDAY PEAK HOUR